Greening and cross-compliance













Gillian Inman, Rural Business Consultant 20 February 2018







Greening (2018)

SR ADVISORY SERVICE

- What is new for 2018?
 - Changes to EFA and Crop Diversification exceptions
 - Changes to crops eligible for Crop Diversification
 - Changes to existing EFA options
 - Introduction of new EFA options
- Issues found at inspections in 2017









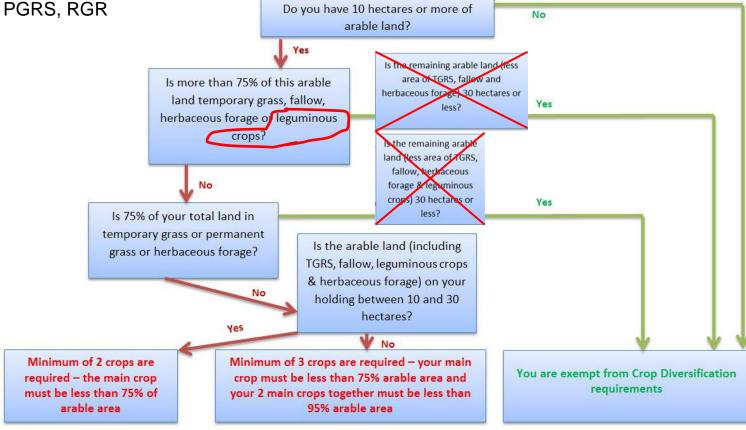






Changes to crop diversification exemptions





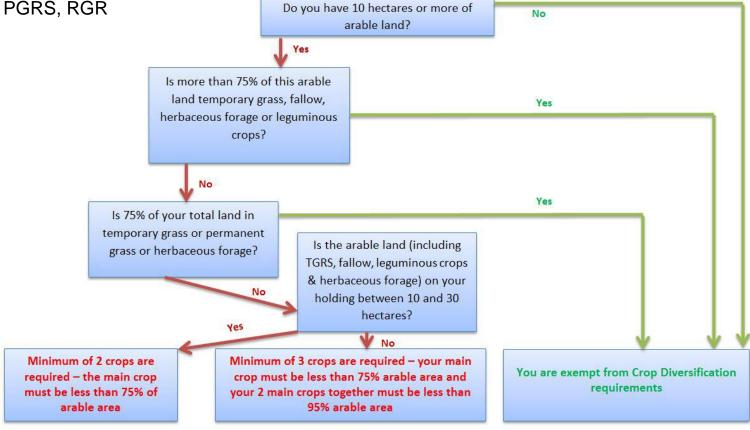






Crop Diversification exemptions





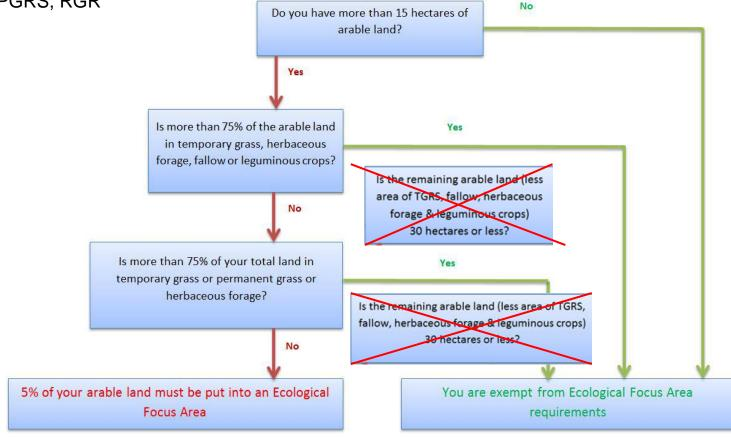






Changes to EFA exemptions





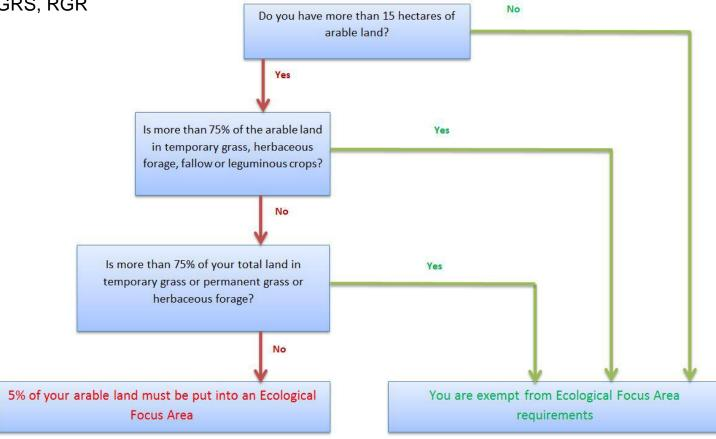






EFA exemptions











Greening calculator

basic Payment Scheme -	Greening Calcula	1101 2010			
CPH:		Client Name:			
Farm Name:					0 4
Land Details	Scottish greening measures in 2018.				SAC
s the land in the Single Application Form	n designated Organic?	Please Select			0110
					CONSULTIN
Enter the a	rea of each crop to be grown	n on non-organic land			v18/08
Arable		% of total arable area			
Potatoes			This assessment has	been prepared exclusively for the use of (the 'Client') as an
Spring Barley				w CAP greening requirements and for no o	
Please Select Please Select				been prepared to be of benefit to anyone on the benefit of the Client alone.	xcept the chefit and no
Please Select Please Select				essment we have relied on information giv	en to us by the Client a
Please Select			on our understandin	g of the CAP Greening rules and regulation	s published by the
Please Select				t as at 24th January 2018.	
Please Select				sponsibility for any inaccuracies in the info ges in the rules and regulations regarding	
Please Select			January 2018.	ges in the rules and regulations regarding	CAP Greening after 24t
Please Select			· ·		
Beans Area claimed EFA Peas Area claimed EFA			Data Protection: SAG	C Commercial Ltd/SRUC may use this data	in aggregate to obtain a
Peas Area claimed EFA Other Legumes Area claimed EFA				evels impact of CAP Reform payments. If y his data please inform us.	ou do not agree to this
Margins EFA			unonymous use or th	is data picase illiorni as.	
Agro -forestry EFA					
Fallow EFA					
TGRS (< 5 year ley) & herbaceous forage			Permanent Past	ture	
Total arable area	0.00 Ha	•	No required action		
Total arabic area	0.00110	% of total agricultural			
Permanent pasture/crops	Area	area			
Rough grazing					
Permanent pasture					
Other					
Other					
Total permanent pasture/crops area	0.00 Ha				
% total land in permanent grass, temporary	grass or herbaceous forage				
Total agricultural area	0.00 Ha		Enter lot	al Agricultural Area as check	
Crop Diversification					1
Based on the information entered above	the following crop rule appli	les:			i
					i
Two crop rule					1
	Is the bo	usiness compliant with t	he two crop rule?		
Main crop			_		
Second crop					
•					
					1
Three crop rule	Is the hus	iness compliant with the	three cron rule?		
Main crop		l compilant with the	Linece crop rune.		
Second crop					
Other Crops					
Fixing Crop					
	ls the business compliant with t	he Main N crop < 75% El	FA N Fixing Crop?		
Total EFA crop					
Main EFA N Crop					
Ecological Focus Areas (EFA)	Door the business no	ed to comply with EFA	requirements?		i
ecological Focus Areas (EFA)	Does the business he	eu to comply with Err	requirements		
Area of EFA required		E	nter area of planne	ed EFA measures	
			On-farm		1
	Amount of any single EFA		Measurement		
FA feature	feature required	Weighting factors	of EFA	Adjusted EFA (ha)	
allow land		1.00			l
Margins		1.50			
Catch Crops		0.30			
Green Cover Nitrogen fixing crops		0.30			
Agro-forestry		1.00			
Hedges (right to claim whole hedge)		10 m2			1
ledges (right to claim half hedge)		5 m2			
			Total Adjust	ted EFA	
	If applica	ble, does the business ha	ive sufficient EFA?		
					1







Other Crop Diversification changes



 Spring and winter spelt have been added to the greening arable crops list

 For purpose of Crop Diversification they are two distinct crops







Changes to use of PPP on EFA options



- Plant Protection Products are <u>not</u> permitted on:
 - EFA fallow during the fallow period (15 Jan 15 July)
 - EFA nitrogen-fixing crops from establishment until after harvest
 - EFA catch crops from date of harvest of the nurse crop until 31 Dec
 - EFA cover crops from establishment until 31 Dec (reminder: crops must be established by 1 Nov)
- Spot herbicide treatment of injurious and invasive weeds is however permitted.







Changes to EFA fallow



- Existing field drains can be maintained in the period 15 Jan to 15 Mar, this is limited to investigation and replacement of pipes/tiles where existing bursts have been identified
- Maintenance of field drains can be undertaken in the period 15 Mar to 15 July but only if approval has been given from the local RPID area office
- EFA fallow is allowed on land claimed in the previous year as five year old temporary grass, i.e. TGRS 5







EFA Fallow - reminder



- On arable land
- Fallow period is 15 Jan to 15 July, inclusive no crop production or grazing permitted
- Change ground cover to establish wild flower mix or wild bird seed mix
- Temporarily store FYM for that field
- Only occasional access use
- Control injurious weeds by spot treatment or hand rouging







Changes to EFA catch crop



- To be eligible for EFA catch crop the main crop must be undersown with a recognised grass seed mix in the Spring
- Clarity that it is a spring sown crop







EFA catch crop - reminder



- On arable land
- Catch crop must be maintained until 31 Dec, inclusive
- Allowed to graze the catch crop after harvest of the nurse crop
- Arable silage for stock feed is not eligible for EFA catch crop - not a main crop as defined in the regulations







Changes to EFA green cover



- Red clover and white clover will count as two separate green cover crops
- EFA green cover crops must be established by 1 Nov







EFA green cover - reminder



- On arable land
- Two or more crops (alfalfa, barley, red clover, white clover, mustard, oats, phacelia, radish, rye, triticale, vetch)
- Maintain cover until 31 Dec, inclusive
- No grazing during maintenance period 1 Nov to 31 Dec







Changes to EFA N-fixing crops



- Mixtures of nitrogen-fixing crops with other crops are permitted, as long as the nitrogenfixing crop accounts for more than 50% of the seed weight
- Red clover and white clover also count as two separate nitrogen-fixing crops
- Weighting factor has increased from 0.7 to 1.0







EFA N-fixing crops - reminder



- On arable land
- Must grow two or more crops (alfalfa, beans, birdsfoot trefoil, chickpea, red clover, white clover, lentil, lupin, peas, vetch)
- Main EFA claimed N-fixing crop is less than 75% of the total area of EFA claimed
- All claimed EFA N-fixing crops are surrounded by a claimed EFA margin i.e. all the way around
- Crops must not be harvested before 1 Aug









- EFA hedges:
 - Hedges that have a length of at least 20m or a length or less than 20m where it meets another hedge at each end are eligible
 - Gaps of less than 20m can be included as part of the hedge; individual trees are considered as part of the hedge
 - Hedge can be any height but must not be wider than 3m wide from the centre of the hedge







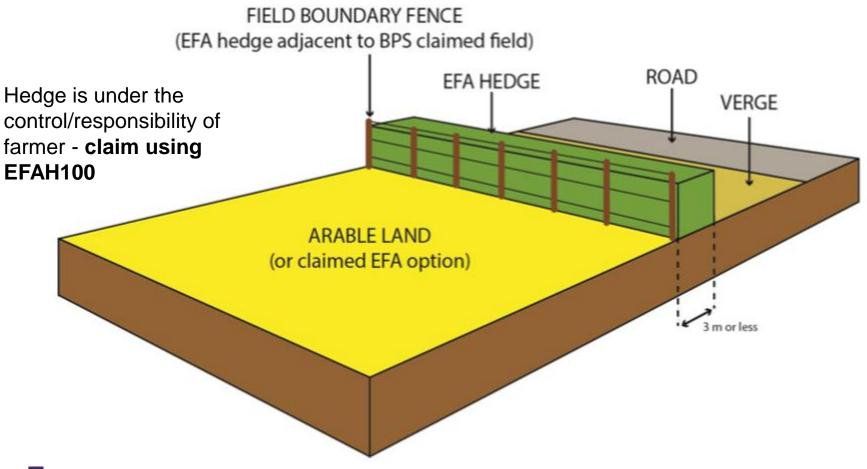
- EFA hedges cont:
 - Hedge must be on or within 5m of arable land or contiguous to a claimed EFA option
 - Each linear meter will equal 10m² of EFA area and if the hedge forms a boundary, each linear meter will equal 5m²
 - Hedges must be managed in accordance with cross compliance i.e. hedge cutting period, no cultivation of land or application of fertiliser and pesticides within 2m
 - EFA map









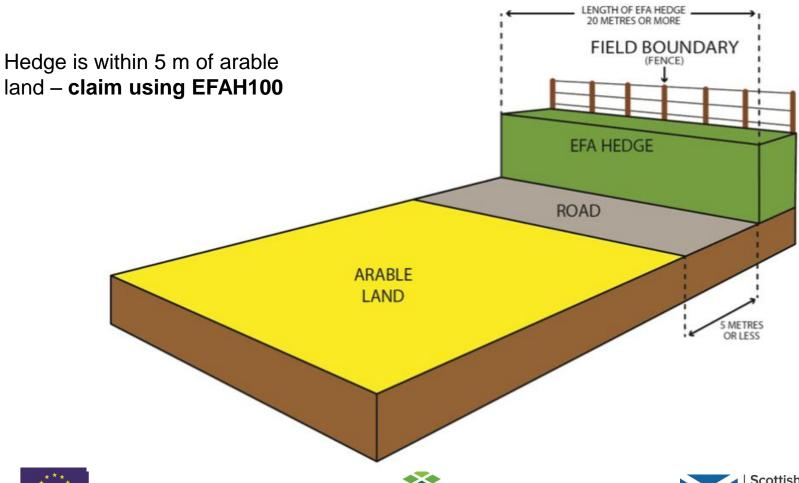








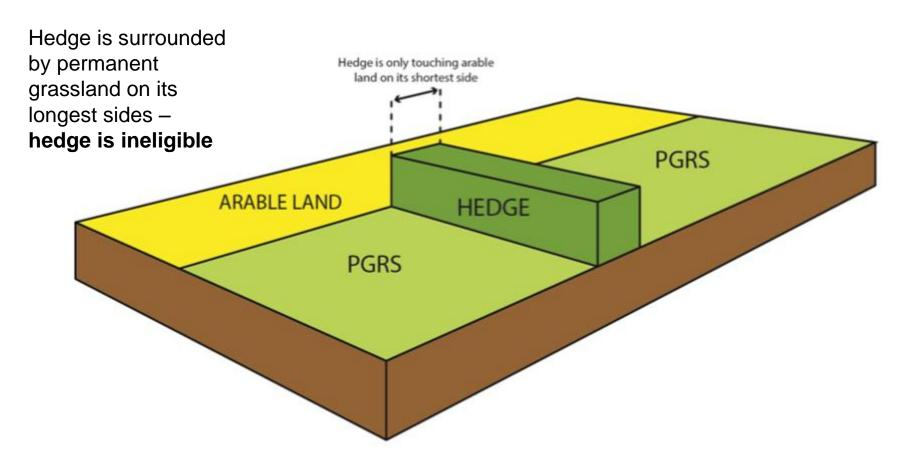










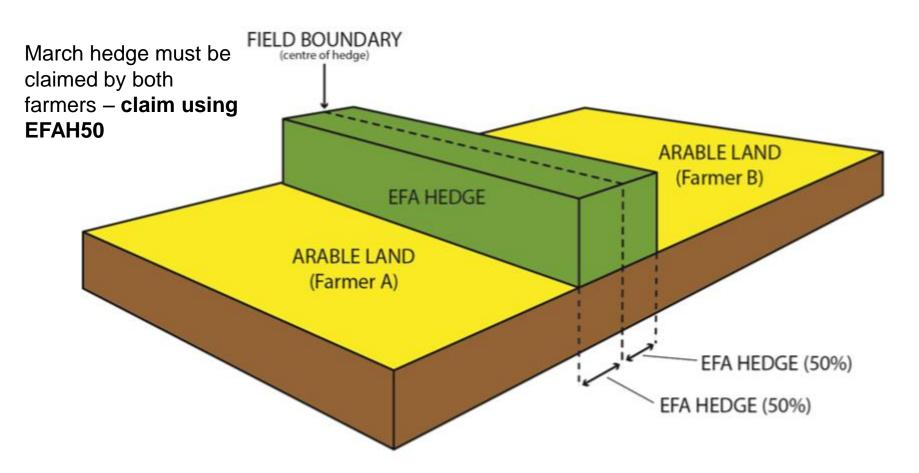




















- EFA Agro-forestry:
 - Agro-forestry planted on BPS eligible arable land in 2015 and planted under a Forestry Grant Scheme since 1 Jan 2015 is eligible
 - Each ha of eligible agro-forestry will be equal to 1ha of EFA
 - EFA map









- EFA margins:
 - EFA margins are an amalgamation of EFA field margin and EFA buffer strip options
 - Between 1 and 20 m wide
 - Be on, adjacent to, or within 5 metres of arable land, or contiguous to a claimed EFA option
 - Can be around a field or splitting two crops with a field









- EFA margins cont.
 - Margins can be cut (including for hay and silage) and grazed after the 15 July but can only be grazed if they do not contain or are adjacent to a watercourse
 - Spoil from ditch cleaning can not be spread on EFA margins

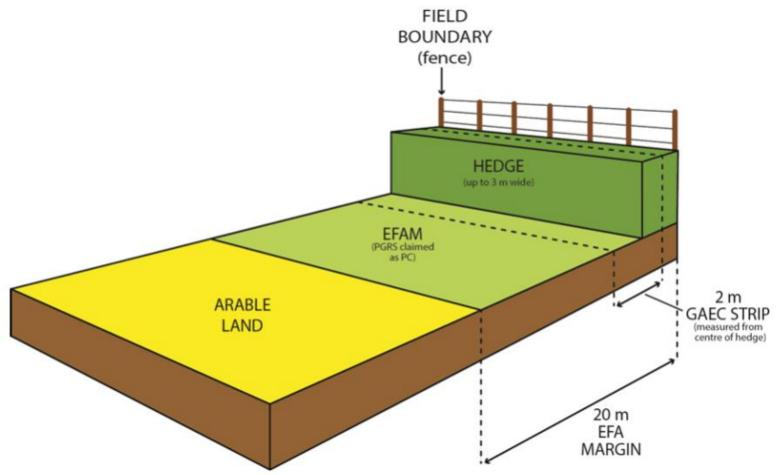






Examples of EFA margins



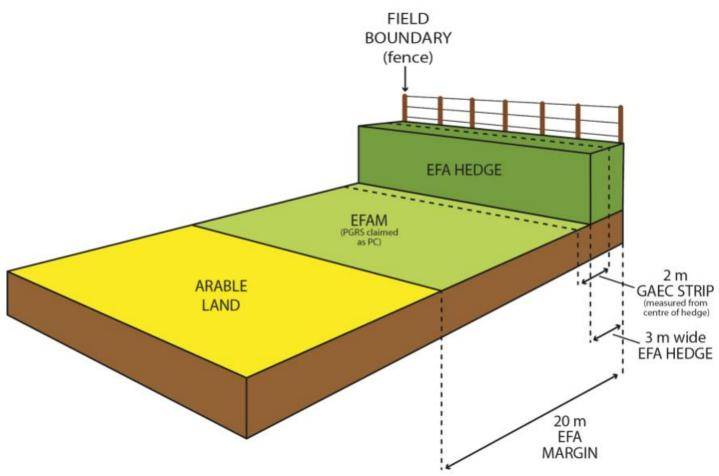










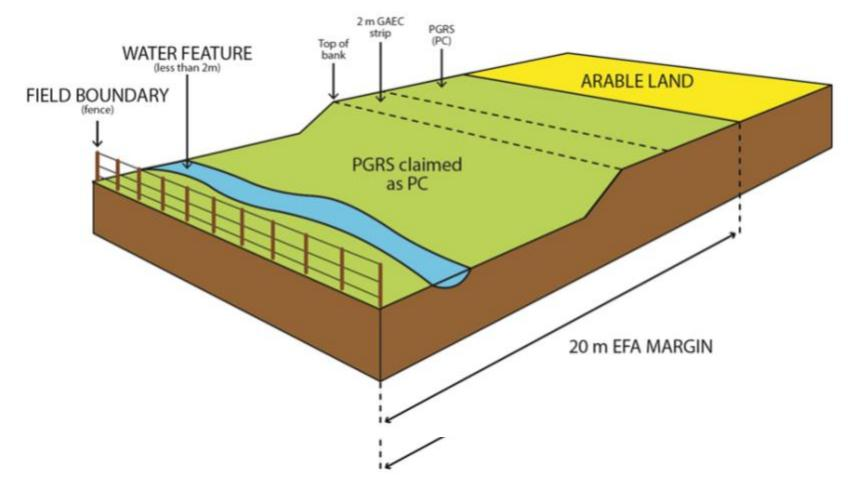










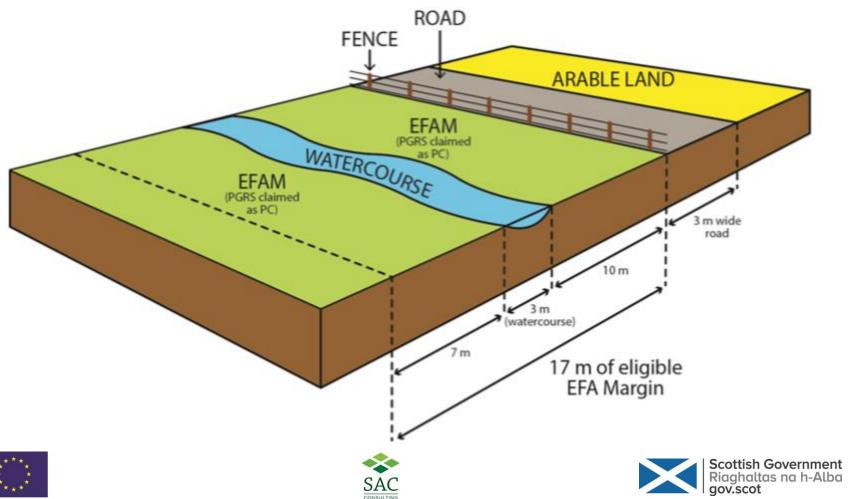
















Issues found at inspection in 2017 SR ADVISORY SERVICE

- Only a few small issues found:
 - Margins/buffers used for access
 - Ineligible activities on fallow during fallow period
 - EFA margin not all the way around N-fixing crop
 - EFA area found was not 5%
 - Maps not being submitted with the SAF







Re-cap of greening



- Permanent grass
 - Nitrogen fertiliser and lime plan, complete by 9 June
- Crop Diversification
 - Requirement to grow 2 or 3 separate crops, if not exempt
- EFA
 - 5% of arable land, if not exempt
 - Now 7 options that can be used
 - Mapping requirements



EFA weighting factors



EFA	Location	EFA option code	EFA contribution
Fallow (area in hectares)	On arable land	EFAFAL	1
Margins (area in hectares)	On, adjacent to or within five metres of arable land or contiguous to a claimed EFA option	EFAM	1.5
Nitrogen-fixing crops (area in hectares)	On arable land	EFANFIX	1
Catch crop (area in hectares)	On arable land	EFACC	0.3
Green cover(area in hectares)	On arable land	EFAGC	0.3
Agro-forestry (area in hectares)	On BPS eligible land in 2015	EFAAF	1
Hedges (length in metres)	On, adjacent to, or within five metres of arable land or contiguous to a claimed EFA option: Hedges (length in metres)	EFAH100	10 m2
	If the producer has the right to claim the whole (eligible) hedge the EFA contribution to be applied is		
	On, adjacent to, or within five metres of arable land or contiguous to a claimed EFA option:	EFAH50	5 m2
	Hedges (length in metres) If the producer has the right to claim only half the hedge the EFA contribution to be applied is		



rnment 1 h-Alba

Greening guidance



 https://www.ruralpayments.org/publicsite/futures/topics/allschemes/basic-payment-scheme/basic-payment-scheme-fullguidance/greening-guidance-2018/







Rural Payments and Services

Q

Home / All schemes / Basic Payment Scheme / Basic Payment Scheme full guidance

Greening guidance (2018)

Guidance for the Greening rules that form part of the Basic Payment Scheme

Introduction and updates

What's new with Greening for 2018

Crop diversification

Rules for crop diversification

Overview

An overview of Greening rules

Ecological Focus Areas

Rules for Ecological Focus Areas

Annexes

A list of terms and definitions we use in this Annexes to this guidance guidance

Permanent grassland

Rules for permanent grassland

Case studies

Examples of how Greening rules can be applied and followed

PDF versions

Current and previous versions of this guidance in PDF form

Basic Payment Scheme full quidance

Introduction

Key dates for 2016

Main features

Payment rates

Eligible hectares and minimum agricultural

activity

Assessing your land eligibility

More...

CONSULTING

Glossary

Cross compliance

SR ADVISORY SERVICE

- Common issues found in 2017
- Reminder of the GAEC rules















Issues found in 2017



- GAEC 1 buffers strips along watercourses
 - Cultivation (ploughing) within 2m of the top of the bank of surface water
- GAEC 5 limiting erosion
 - Poaching resulting in erosion
- GAEC 7 retention of landscape features
 - Cultivation (ploughing) within 2m of hedges
 - Hedges cut before 31 Aug (not for road safety reasons)
 - Hedges and dykes removed without permission

Issues found in 2017 cont.



- SMR 1 NVZ
 - N applications exceeding Nmax
 - Record keeping
- SMR 10 use of plant protection products
 - Applications
- SMR 4 Food and feed law
 - Record keeping for plant protection products







Issues found in 2017 cont.



- SMR 7 Cattle identification and registration
 - Ear tags missing or not replaced within 28 days of physical inspection
 - Information missing or incorrect in records (including dates of birth and death, movements)
 - Failure to notify CTS within appropriate timelines of births, movements and deaths
 - Animals with no passports or records with no animals
 - Death of animal, passport not returned







Issues found in 2017 cont.



- SMR 8 Sheep and goat identification
 - Slaughter tagged sheep not upgraded to full EID by 12 months of age
 - Sheep untagged after reaching tagging age
 - Excessive numbers of sheep with missing ear tags
 - No stock of red tags on holding or red tags not being used for re-identifying non-homebred sheep
 - Record of identification not maintained
 - Record of replacement identification not maintained
 - Inaccurate / incomplete records (including deaths)







GAEC 1- Buffer Strips along watercourses

















GAEC 1- Buffer Strips along watercourses



- You must <u>not</u>
 - Cultivate land or apply pesticides within 2m of the top of a bank of surface water
 - Apply fertilisers to land if there is significant risk of nitrogen entering surface water
 - Apply organic manure or locate field heaps within 10 metres of any surface water or 50 metres of any well, borehole, etc for the supply of water







GAEC 5 - Minimum land management reflecting site specific conditions to limit erosion



- You must:
 - Prevent the erosion of the banks of watercourses, watering points and feeding areas from overgrazing or heavy poaching by livestock

Put in place appropriate measures to limit soil

erosion if agronomic or weather conditions prevent the subsequent crop or a cover from being sown







GAEC 7- Retention of landscape features



- You must <u>not</u>
 - Remove or destroy drystane or flagstone dykes, turf and stone-faced banks, walls, hedges, ponds, watercourses or trees without consent
 - Trim hedges or lop branches off trees from 1 Mar and 31 Aug, inclusive, except for road safety reasons
 - Cultivate land within two metres of the centre line of a hedge
 - Apply fertilisers or pesticides within two metres of the centre line of a hedge
 - Alter, damage or destroy a Scheduled Ancient Monument without consent





Cross Compliance Guidance



https://www.ruralpayments.org/publicsite/futures/topics/inspections/all-inspections/cross-compliance/



Home / Inspections / All inspections

Cross Compliance inspections

Inspections that check on a number of different regulations

Overview of Cross Compliance

Find out what Cross Compliance is and what we look for

<u>Detailed information on Cross</u> <u>Compliance</u>

Detailed information about Cross Compliance inspections

Inspection outcomes

What will happen after your inspection

Types of inspections

Administrative checks
Bee inspections
Capital inspections
Poultry inspections
Forestry inspections
Horticulture inspections
More...

Related content

Good Agricultural and Environmental
Conditions
Statutory Management Requirements



Download guidance

Download a combined PDF version of the quidance in this section





Inspections - Tips



- Have a system for recording information computer or paper
- Know the rules

• Have NVZ, spray, dipping and vet records up to date too

Where Register for Male Bovine Animals

SAC

Sac

Scottish Sernment Right to Server Male Service Animals

Sac

Thank You









