CROSS COMPLIANCE, GREENING & AGRI-ENVIRONMENT SCHEMES













20TH MARCH 2017

SAMANTHA STEWART - ELGIN







Cross Compliance



- Mandatory for anyone receiving support payments
- Two elements to Cross Compliance
 - 1. Statutory Management Requirements (SMRs)
 - Good Agricultural & Environmental Conditions (GAECs)

Guidance updated in 2015







SMR 1 - NVZs



- Local NVZ area
 - Moray, Aberdeenshire, Banff & Buchan

Some areas removed from NVZ area in 2016

Often missing or not fully complete at farm inspections







Who keeps the NVZ records?



Occupier who uses the land for more than 2 years

 Person letting out the land if grazing let or short term let

- Only for land within the NVZ boundary
 - Can be part of a farm if on the boundary








NVZ Plan



- A Fertiliser & Manure Management Plan
 - To be completed annually

To be in place by 1st March

Kept for at least 3 years









SMR 10 – Plant Protection



- Authorised use of plant protection products
- Safe storage
- Disposal
- Operator safety
- Minimise spray drift

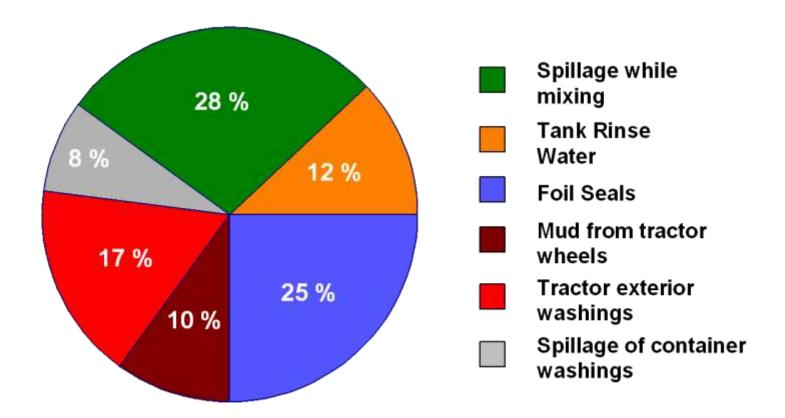






Sources of Farm Pesticide Pollution





Results from Year 1
Bayer CropScience Cherwell Study







GAECs



- GAEC 1 Buffer strips
- GAEC 2 Water abstraction
- GAEC 3 Protection of groundwater
- GAEC 4 Minimum soil cover
- GAEC 5 Limit erosion
- GAEC 6 Soil organic matter
- GAEC 7 Retention of landscape features







GAEC 1 – Buffer Strips



 Minimise risk of nutrients/chemicals entering surface water

- Organic manure MUST be applied and stored at least:
 - 10m away from any surface water
 - -50m away from a water supply / borehole







GAEC 1 – Buffer Strips



- 2m from the top of the bank
- 2m from centreline of a hedge
 - No application of chemicals (spot treatment of injurious weeds allowed)
 - No application of fertiliser
 - * No cultivation of land

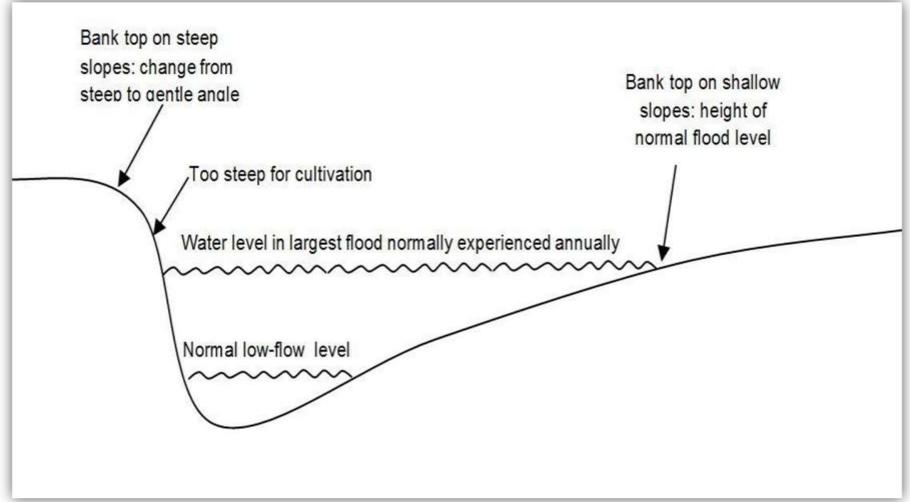






Top of the bank?











Top of the Bank? Shallow Slope SR ADVISORY SERVICE





Top of the Bank? Shallow Slope SR ADVISORY SERVICE



Bank top on shallow slopes: height of normal flood level, here where the coarse sediment stops and vegetation type changes



Top of the Bank? Steep Slope SR ADVISORY SERVICE









GAEC 3 - Groundwater Protection



- You must not cause or permit an activity which is likely to cause pollution to groundwater by allowing discharge of dangerous substances (indirect or directly) into ground water
 - Examples:
 - Overflowing sheep dipper
 - Leaking diesel tank
 - Inappropriate disposal of pesticide washings / waste tractor oil







GAEC 3 - Groundwater Protection



- Disposal of wastes/substances to land
 - Examples: distillery waste, sheep dip, compost etc.
 - MUST obtain license from SEPA
 - MUST comply with conditions of granted license
 - Identified disposal sites
 - Maximum disposal volume
 - Number of disposals per site per year (sheep dip = 1 per year)
 - Dilution rates
 - Keeping disposal records







Minimise Soil Erosion



- GAEC 4 Minimum soil cover
 - Winter soil cover until end February unless preparing for next crop

Secondary cultivations left close to sowing















GAEC 5 - Limit Erosion



- Protect against soil erosion in certain situations:
 - Bank erosion from:
 - Watering points
 - Feeding areas
 - Overgrazing
 - Livestock trampling
 - Use sediment traps / barriers if fields are unsown and conditions give rise to potential soil erosion





GAEC 7 – Landscape Features



- Drystane/flagstone dykes
- Hedges
- Trees (isolated, in a line/group)
- Ponds/watercourses
- Walls
- Turf/stone-faces banks
- MUST not be removed/destroyed without prior written consent from Scot Gov







GAEC 7 – Landscape Features



- Hedge trimming
 - To only be carried out between 1st
 September until end February.

- Scheduled Ancient Monuments
 - Must not be altered, damaged or destroyed without prior consent of Scot Gov







Greening - EFA



- Fallow (1ha = 1ha EFA)
 - No production 15th Jan to 15th July
- Buffer Strips (1ha = 1.5ha EFA)
 - No grazing
 - If mown, the cuttings must be removed
- Field Margins (1ha = 1.5ha EFA)
 - No Grazing
 - May be topped after 31st Aug (not silage/hay)







Greening - EFA



- Catch Crops (1ha = 0.3ha EFA)
 - Main crop undersown with grass mix
 - Retained until 31st Dec
- Green Cover (1ha = 0.3 EFA)
 - Establish between 1st March & 1st October
 - Maintain cover until 31st December
 - No grazing/harvest







Greening - EFA



- N-Fixing Crops (1ha = 0.7ha EFA)
 - 2 N crops surrounded by EFA Field Margin
 - No harvest before 1st August
 - Can be grazed after 1st August
 - But not the field margin







Agri-Environment Scheme



Arable options:

- Wild Bird Seed for farmland birds
- Forage Brassicas for farmland birds
- Unharvested conservation headlands
- Beetlebanks / Grass Strips in Arable fields
- Retention of winter stubbles
- Stubbles followed by green manure
- Water margins in arable fields







Thank You









